FORT COLLINS INTERAGENCY DISPATCH CENTER ANNUAL REPORT 2019



NARRATIVE

Across the FTC Zone 2019 was a below average year for fire starts and acreage burned. Resources responded to the first fire on Jan. 25^{th} in Clear Creek County and the last fire of the year on Dec. 22 on the North Zone of the Forest in Canyon Lakes RD.

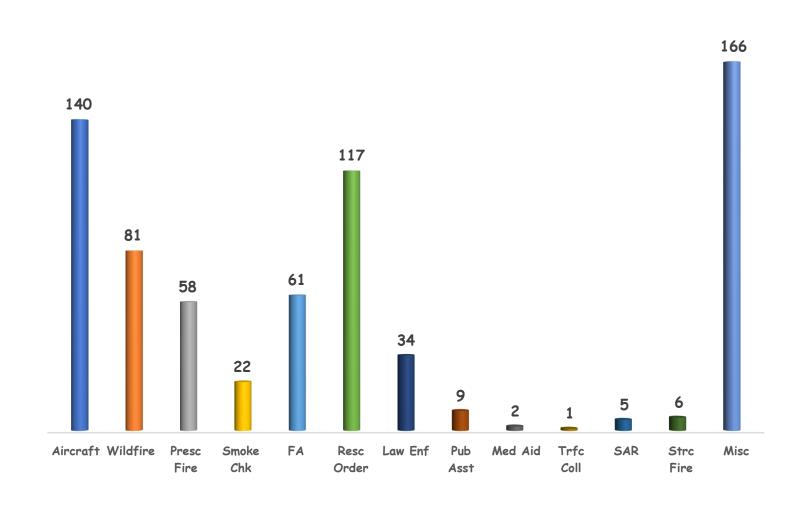
Fire activity across the entire RMA was below average, in fact Nationwide activity was less than normal, with the exception of Alaska. The Arapaho-Roosevelt NF utilized the down time to accomplish RX fire activity across the forest, including broadcast burning during every month with the exception of June.

Dispatch staffing was dynamic in the sense that 2 Assistant Center Manager detailers provided coverage while the ACM was detailed for 120 days from May-August. Three new temp. employees were hired and trained, while several injured firefighters also provided additional support to the center.

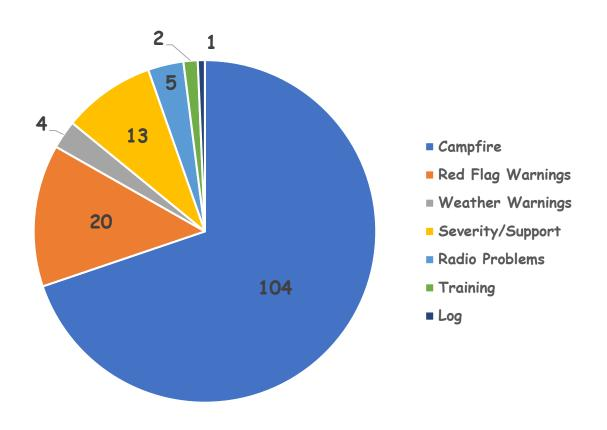
Fall saw an uptick in activity across the Zone and RMA, including prepositioned Crews and Aircraft on the zone, and multiple staffing extensions.

Fall was also the beginning of the Dispatch Centers' move from the 1st floor of the Forest Supervisors office to the garden Level of the same building. Now mostly complete, this move more than doubles our footprint and allows for a dedicated expanded dispatch area as well as a separate office and meeting space for the Center Manager, and Assistant.

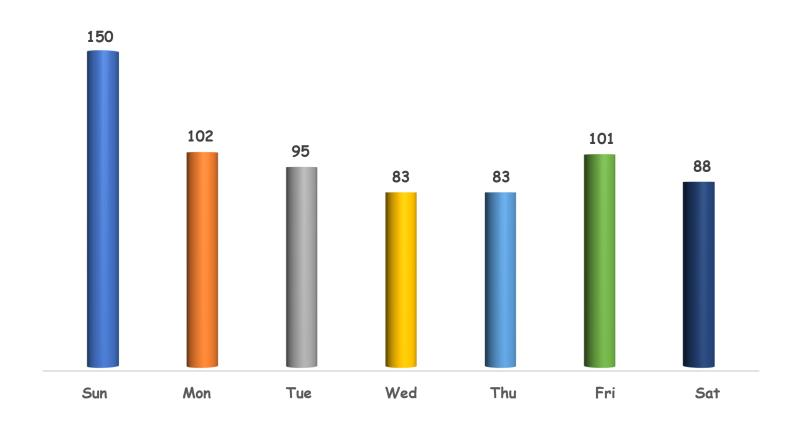
2019 ALL INCIDENTS BY TYPE



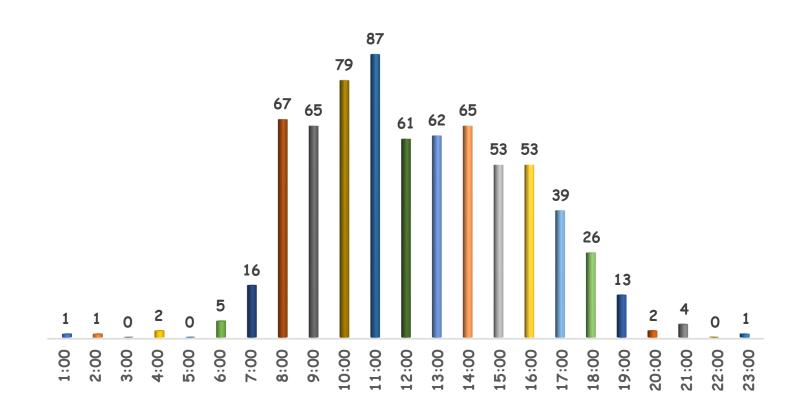
MISCELLANEOUS INCIDENT BREAKDOWN



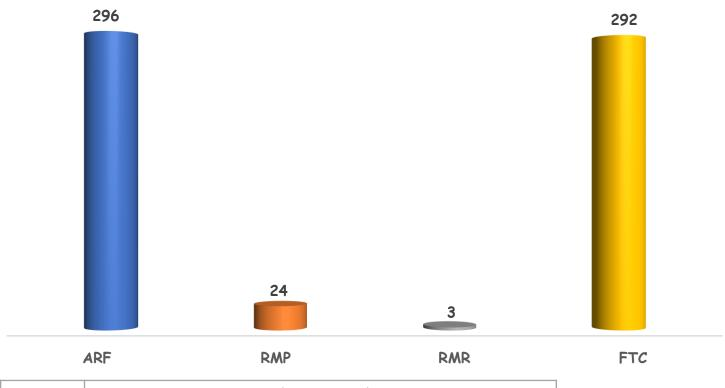
OF INCIDENTS BY DAY OF WEEK



TOTAL # OF INCIDENTS BY TIME OF DAY

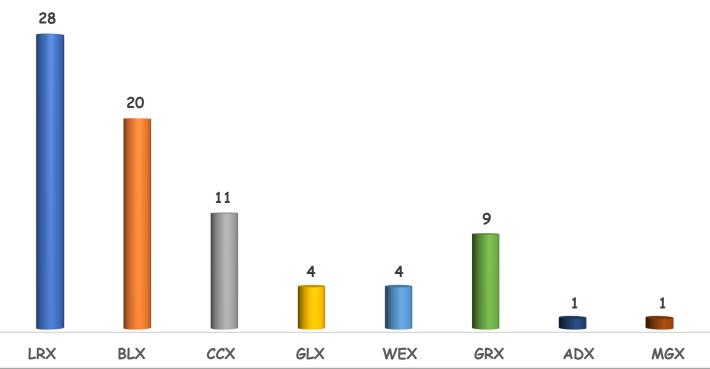


TOTAL # OF INCIDENTS BY FEDERAL AGENCY



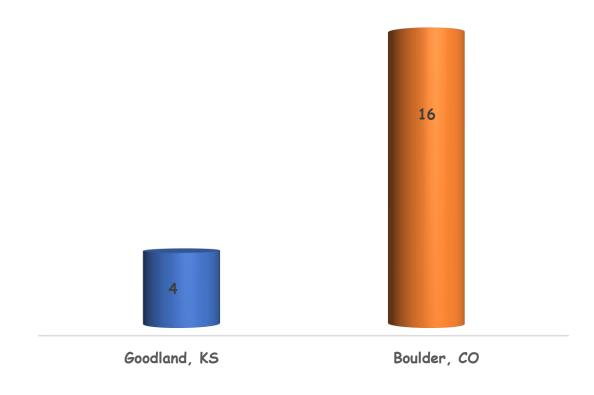
ARF	Arapaho-Roosevelt NF
RMP	Rocky Mountain NP (NPS)
RMR	Rocky Mountain Arsenal Wildlife Refuge (FWS)
FTC	Fort Collins Interagency Dispatch Center

TOTAL # OF INCIDENTS BY COUNTY



LRX	Larimer County	WEX	Weld County
BLX	Boulder County	GRX	Grand County
CCX	Clear Creek County	ADX	Adams County
GLX	Gilpin County	MGX	Morgan County

RED FLAG WARNINGS BY NWS OFFICE

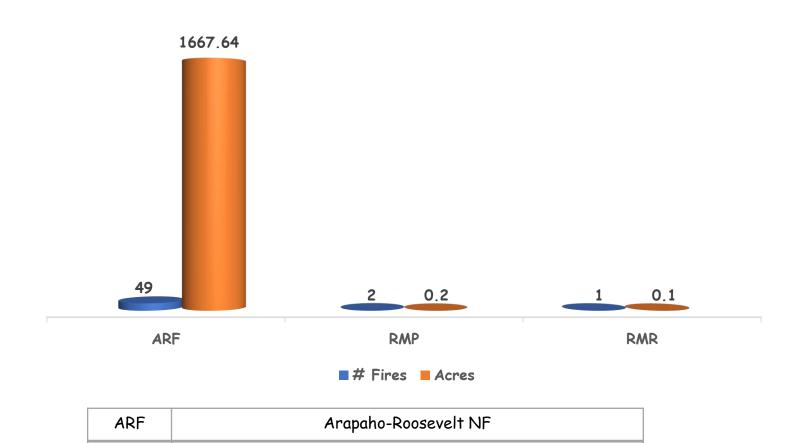


2019 FTC ZONE FIRE TOTALS

UnitT	# Fires	Total Acres	Human Cause	Acres	Lightning	Acres
Arapaho Roosevelt NF	49	1668	43	1567	6	101
Rocky Mountain NP	2	0.2	2	0.2	0	0
Rocky Mountain Arsenal	1	0.1	1	0.1	0	0
Boulder County	2	0.2	2	0.2	0	0
Clear Creek County	6	2.9	5	2.8	1	0.1
Gilpin County	2	0.2	2	0.2	0	0
Larimer County	12	1207.05	9	1206	3	0.45
Morgan County	1	296	1	296	0	0
Weld County	3	759.1	3	759	0	0
TOTAL	78	3,934				

Year	# Fires	Total Acres
2018	100	12,899
2017	117	38,905
2016	130	11,013
2015	110	13,866
2014	81	2,257
5 Yr Avg	107	15,788
2019	78 (73%)	3,934 (25%)

FIRES AND ACRES BY FEDERAL AGENCY



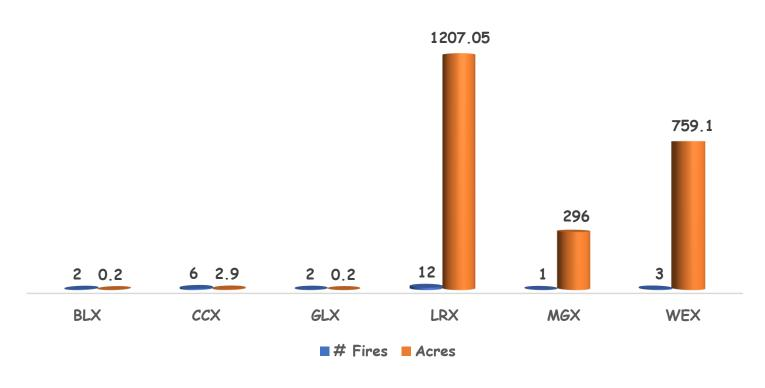
Rocky Mountain NP (NPS)

Rocky Mountain Arsenal Wildlife Refuge (FWS)

RMP

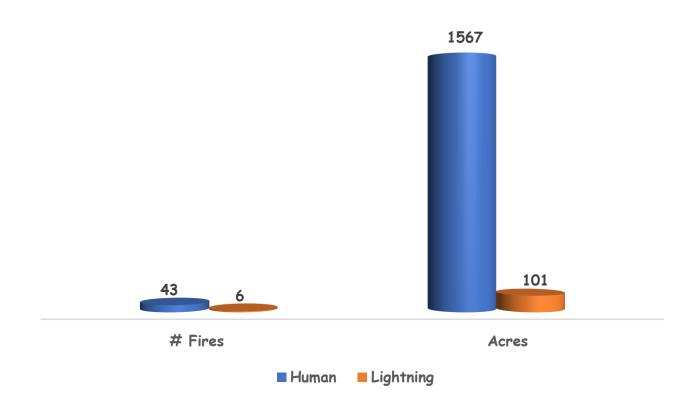
RMR

FIRES AND ACRES BY COUNTY



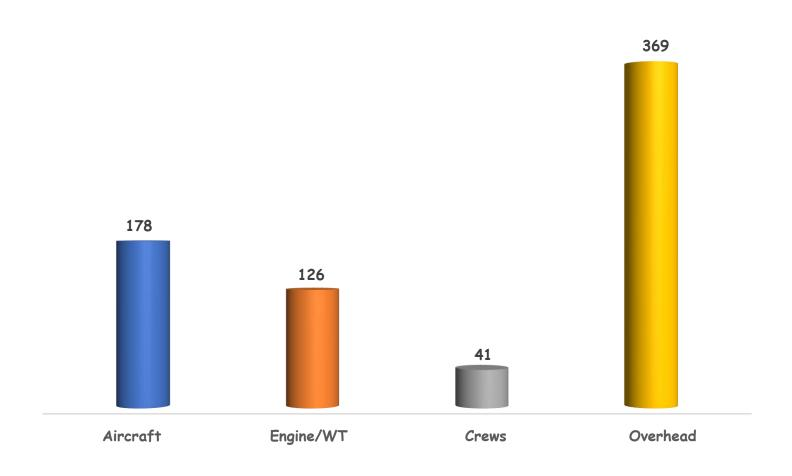
BLX	Boulder County	LRX	Larimer County
CCX	Clear Creek County	MGX	Morgan County
GLX	Gilpin County	WEX	Weld County

ARAPAHO-ROOSEVELT FIRES AND ACRES BY CAUSE

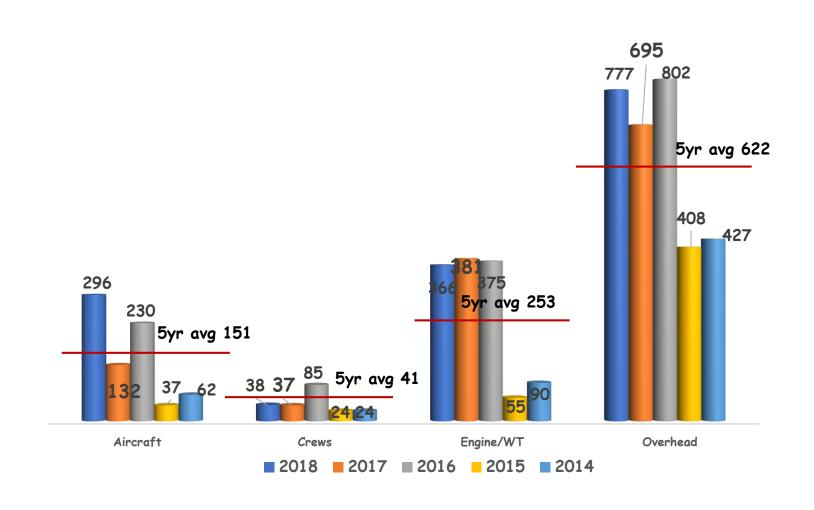


2019 RESOURCE ORDERS

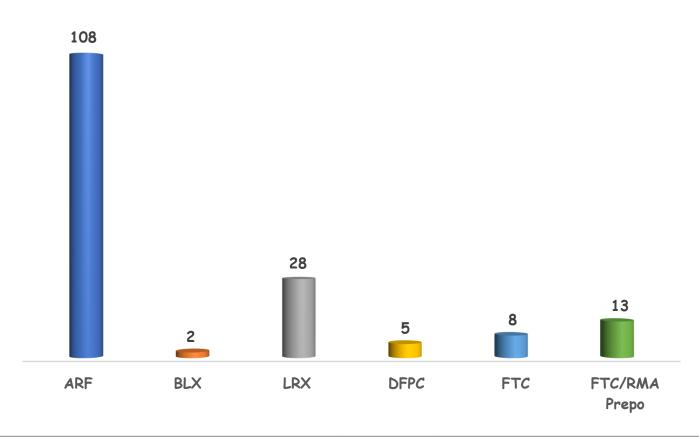
TOTAL REQUEST BY CATALOG 2019



5 YEAR REQUEST AVERAGE BY CATALOG

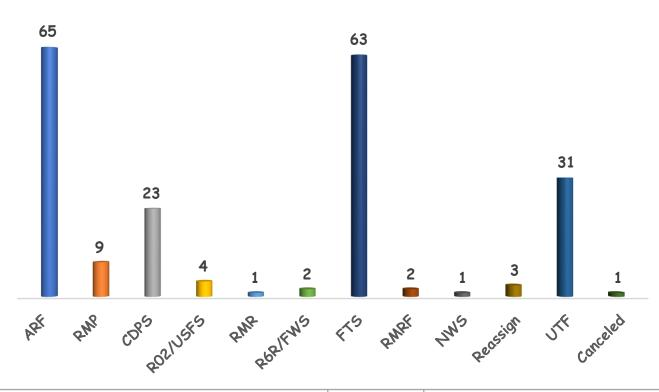


OVERHEAD REQUEST IN ZONE BY AGENCY



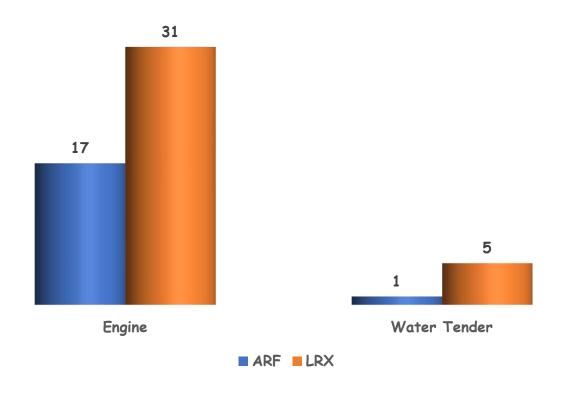
ARF	Arapaho-Roosevelt NF	DFPC	Division of Fire Prevention & Control
BLX	Boulder County	FTC	Fort Collins Interagency Dispatch
LRX	Larimer County	FTC/RMA	Rocky Mountain Area Preposition

OVERHEAD REQUESTS OUT OF ZONE BY AGENCY

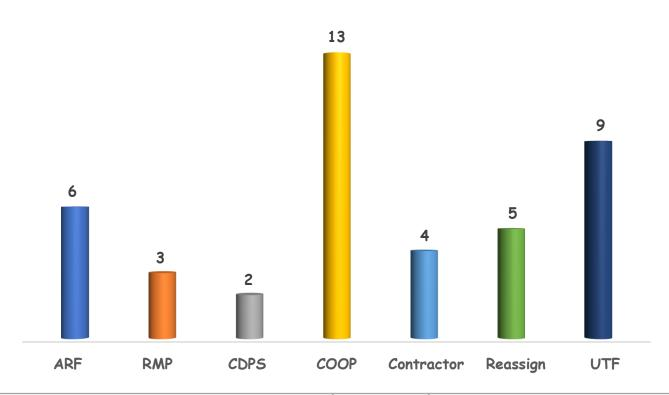


ARF	Arapaho-Roosevelt NF	R6R/FWS	USFWS RO
RMP	Rocky Mountain NP	FTS	Fort Collins Area Cooperators
CDPS	CO Division Prevention Control	RMRF	Rocky Mountain Research Station
R02/USFS	USFS RO	NW5	National Weather Service
RMR	Rocky Mountain Arsenal (FWS)	UTF	Unable to Fill

ENGINE / WT REQUESTS IN ZONE BY AGENCY

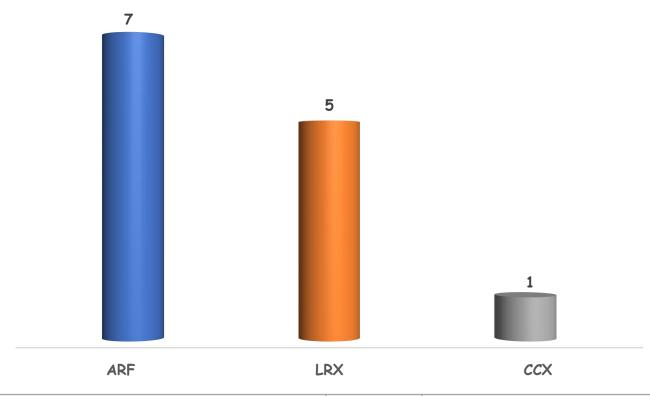


ENGINE / WT REQUESTS OUT OF ZONE BY AGENCY



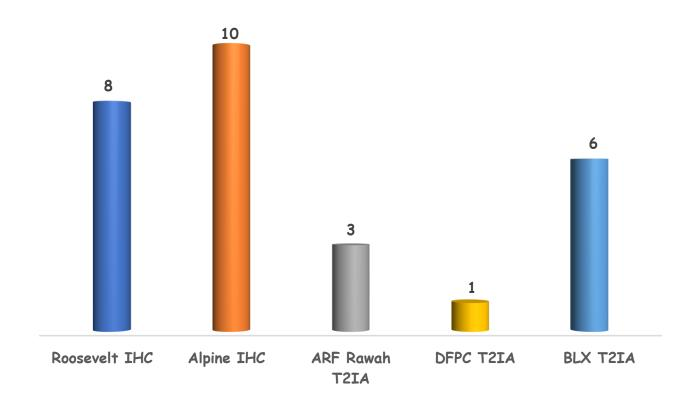
ARF	Arapaho-Roosevelt NF	COOP	Cooperators
RMP	Rocky Mountain NP	Contractor	Contracted VIPR resources
CDPS	CO Division Prevention Control	Reassign	Reassignments

CREW REQUESTS IN ZONE BY AGENCY

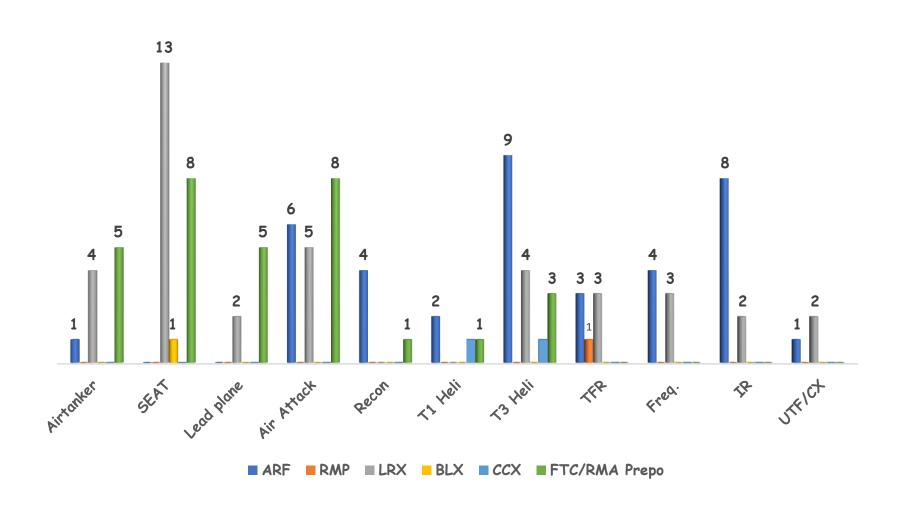


ARF	Arapaho-Roosevelt NF	CCX	Clear Creek Coutny
LRX	Larimer County		

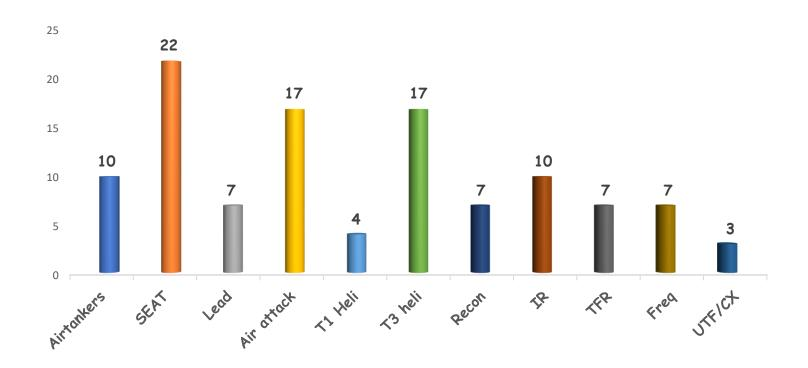
CREW REQUESTS OUT OF ZONE BY AGENCY



AIRCRAFT REQUESTS IN ZONE BY AGENCY

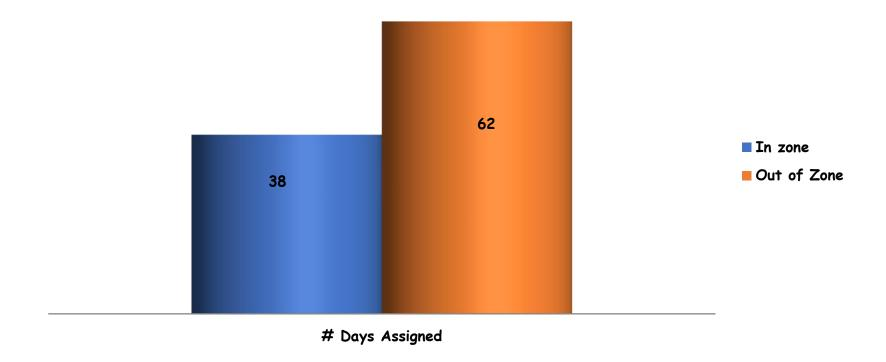


AIRCRAFT REQUESTS IN ZONE BY TYPE

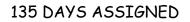


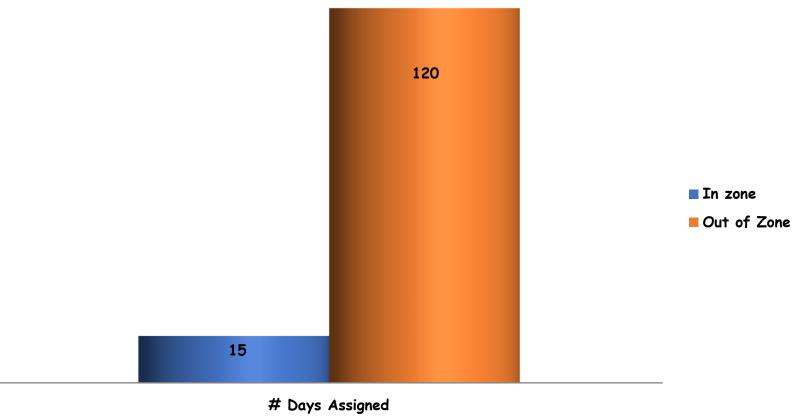
HELICOPTER 2BH

100 DAYS ASSIGNED



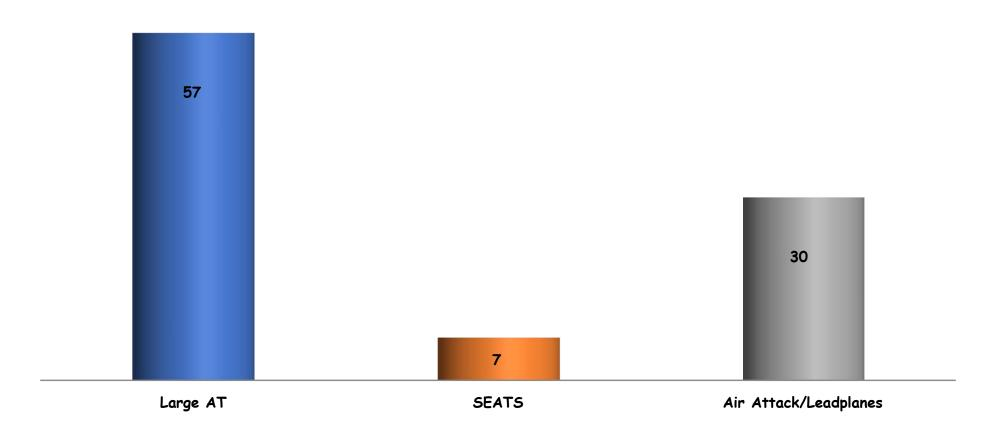
HT 718





JEFFCO AIRTANKER BASE TOTALS

64 missions for 164,295 gallons of retardant 2,972 gallons of water.



FNL SEAT BASE TOTALS

46 Missions for 31,446 Gallons (retardant, water enhancer, water)

